Morris Master Plan

Update from the Regional Planning Commission of Greater Birmingham
Kickoff Phase Public Involvement Results

November 09, 2021

Morris Master Plan

What is a City Master Plan and why is it needed?

COMPREHENSIVE LAND USE PLAN

FOR THE CITY

OF

MORRIS, ALABAMA

Adopted
May 13, 2002
by the Morris City Council

As developed, prepared and adopted by the Morris Planning & Zoning Commission, with the guidance and assistance of the Jefferson County Department of Land Development, on April 8, 2002

19 years have passed since the 2002 Comprehensive Plan was adopted

Plans are generally meant to be updated every 5-10 years in order to reflect community changes and priorities

What is a Master Plan?

Morris' road map for making long- and short-range policy decisions:

 Intended to guide future growth and redevelopment of the city (by guiding zoning decisions and public/private investments)

 Useful for making recommendations regarding community services, infrastructure, community character and economic vitality

The Master Plan process helps to answer:

What is the state of the City today?

What are the issues today and the vision for the future?

How will the City achieve that vision for the future?


How will the City know it's achieving that vision?

Analyzing Existing Conditions

Gaining Public Input

Developing an action-oriented City Master Plan

Using the Plan & Implementing the Recommended Actions



Morris Master Plan

Kickoff Phase Public Outreach Methods and Summary



Thursday September 16

5:30pm to 7pm at Morris Senior Center 601 Morris Majestic Rd, Morris, AL 35116 Morris is planning for its future, and you get a say in it! The City is creating its first ever Master Plan that will act as a policy document to guide future land use, infrastructure, and capital improvement decisions for years to come. Drop by any time to the Open House to share your thoughts at interactive table activities! For more information and for other ways to give your input online, please visit www.MorrisMasterPlan.com.

www.MorrisMasterPlan.com

Kickoff Open House


September 16, 2021

18

In-person Attendees

15

Virtual Meeting Attendees

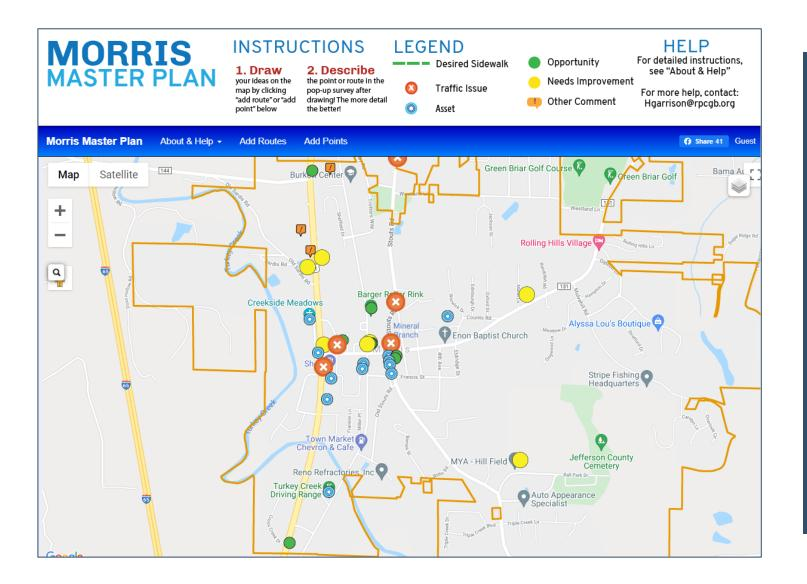


Visioning Survey

Online and hard copies

228

Respondents



Map Your Ideas Activity

Online Wikimap and Open House activity

37

Comments

QUALITY OF LIFE

ELEMENTS	WHAT'S WORKING	WHAT'S NOT WORKING	WHAT'S NEEDED
Central Town Area of Morris			
Community Facilities (Town Hall, Senior Center, Volunteer Fire Department, etc.)			

Parks & Re

Morris Town Park, Mo Memorial Park, ma recreational pi

Entertainmer and Dining O

Access to Ch Healthcare

(Are there any quality

TRANSPORTATION & INFRASTRUCTURE

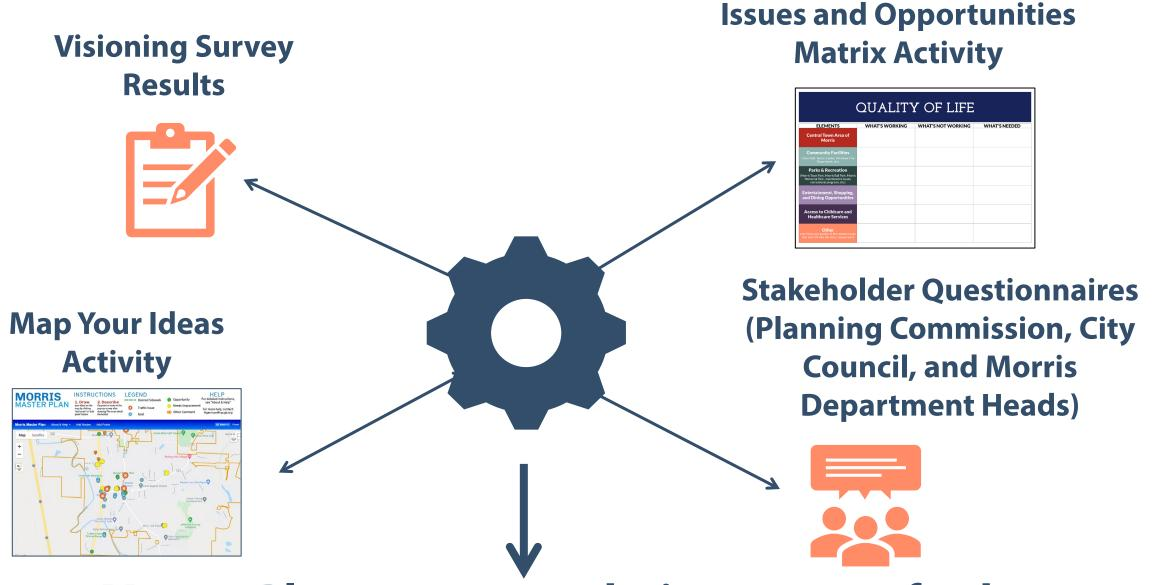
ELEMENTS	WHAT'S WORKING	WHAT'S NOT WORKING	WHAT'S NEEDED
Mobility Choices (Where are new sidewalks and bicycle facilities needed?)			
Street Maintenance (Note areas were improvements are needed; bad pavement conditions, etc.)			Pothole repair on Old Highway 31
Traffic Issues and Speeding Areas		Speeding on Glennwood Road from Ball Park Drive to Turkey Creed Speeding on Morris Sardis Road Drivers use Morris Sardis Road to bypass the signal at Morris Majestic Road and Highway 31, causing additional congestion	Traffic control throughout the Town, including durring commute hours and when schools begin and end Desire for traffic lights at 4-way stop on Morris Majestic Road Desire for right turn lane from Morris Majestic Road to Highway 31 North
Utilities / Internet Access			Improved internet service down Glennwood Road to Town limits

Issues and Opportunities Matrix Activity

Open House activity

12

Comments



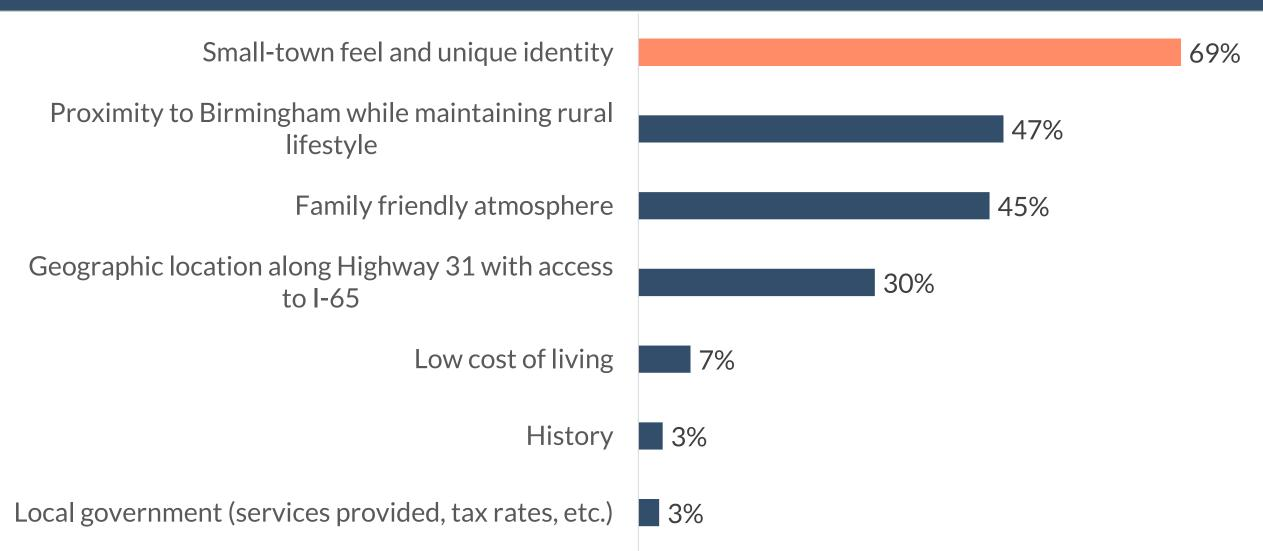
Master Plan recommendations get crafted as a direct result of public input methods



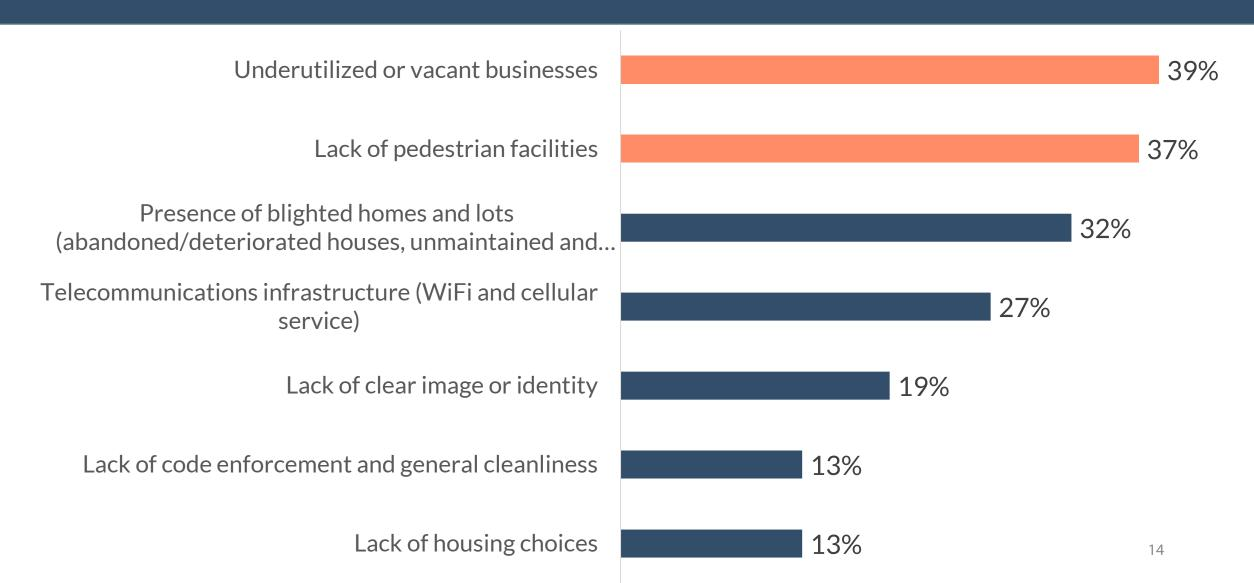
Visioning Survey Results

Survey was open May 11, 2021 – September 24, 2021 228 respondents

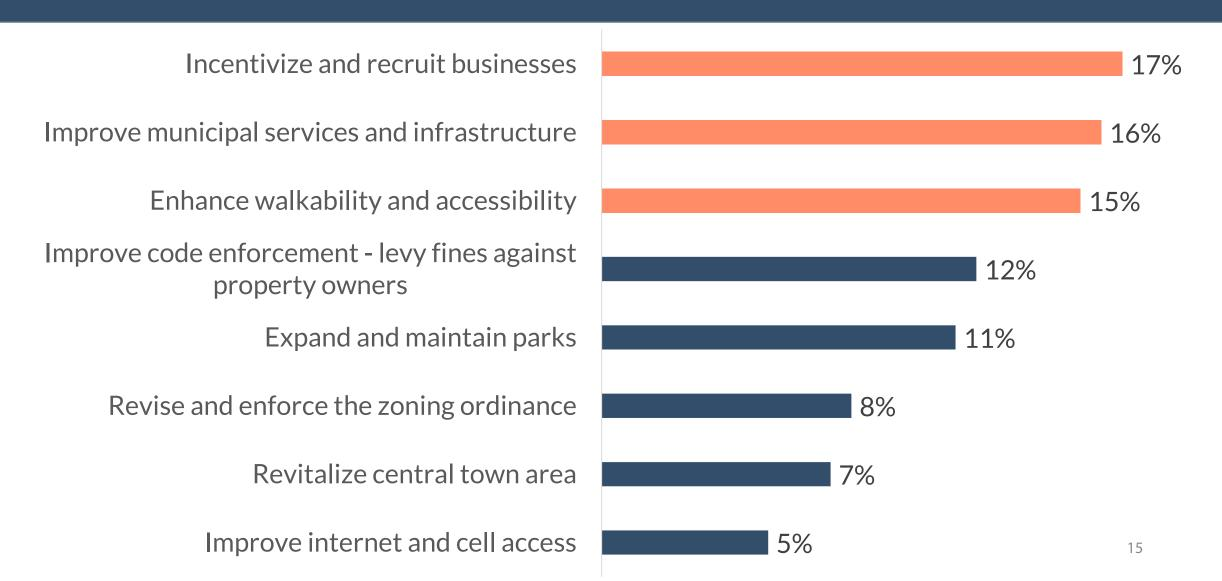
What do you consider to be Morris' top 2 strengths? (Choose up to 2)



What do you consider to be Morris' top 2 weaknesses? (Choose up to 2)



How should the City of Morris address these issues?



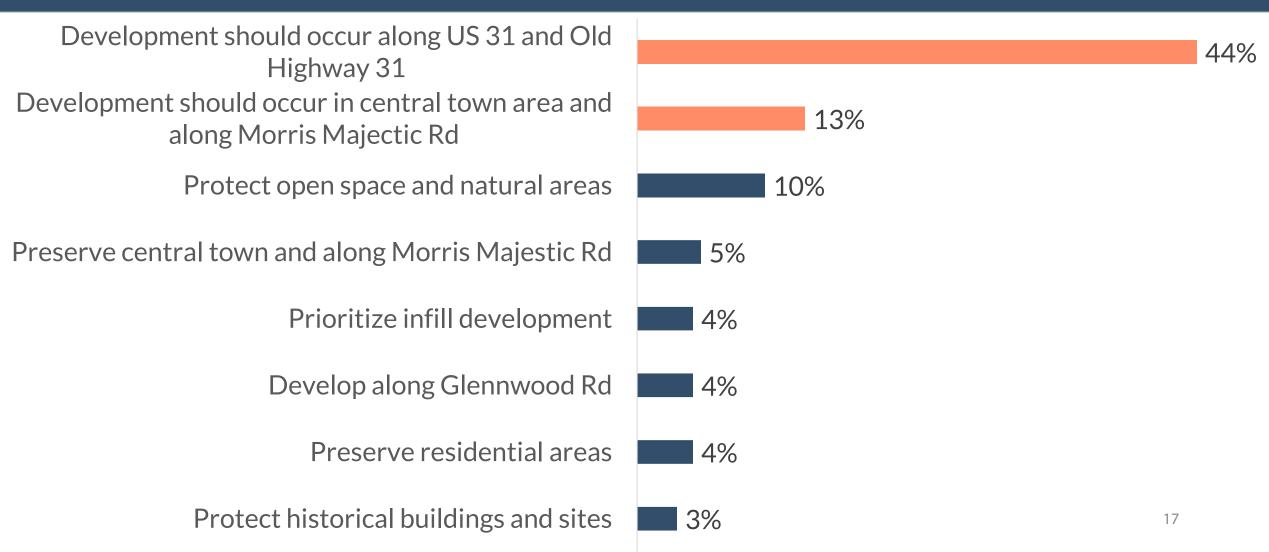
How should the City of Morris address these issues?

Question 3 - Continued

- Apply for grants to pay for needed improvements and services
- Improve communication with residents
- Hold community clean-up days
- Provide additional ways for residents to get involved
- Attract businesses to the US 31 corridor and to vacant buildings and lots within Morris
- Streamline the development process

- Consider expanding sanitary sewer service
- Construct new parks in underserved areas
- Revitalize the central town area
- Partner with Jefferson County to improve roadways
- Improve the US 31 and Morris Majestic Road intersection
- Construct sidewalks and bicycle lanes

Where do you think future development should be directed in Morris? What areas in Morris should be protected from development?



Based on your experience, what is working well regarding the City's zoning and subdivision regulations? What needs to change?

Question 5 (continued on next slide)

Consider updating the Morris Zoning Ordinance to:

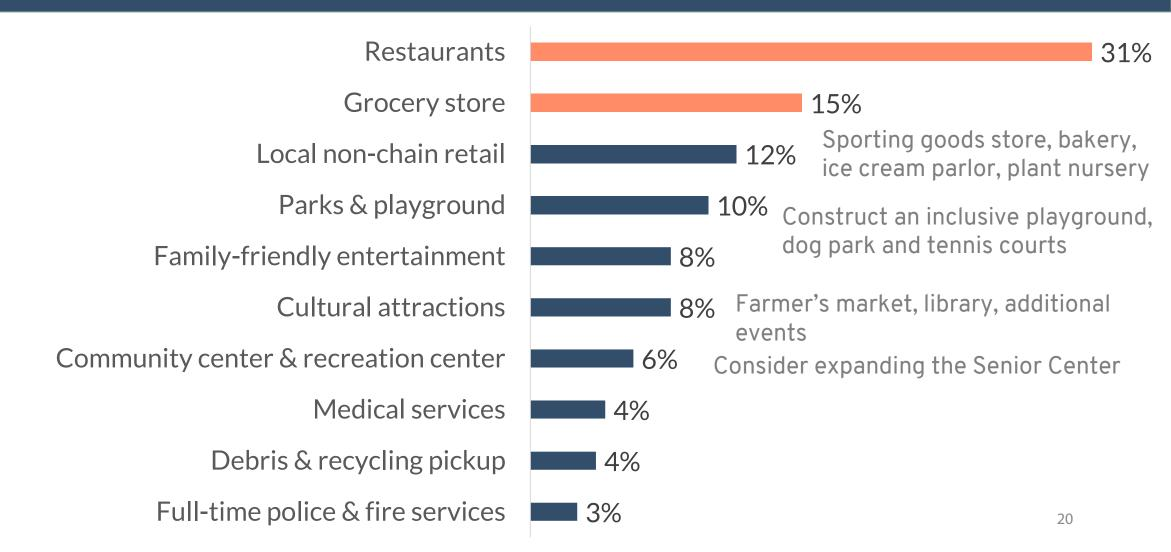
- Improve the quality of our homes provide a durable building requirement, window transparency / glazing requirement, façade enhancements.
- Revise lot sizes as needed preference for larger lot homes with larger front and side setbacks and concern for 'tract home' appearance.
- Revise stormwater management standards and consider offering incentives.
- Revise development timing standards ensure development occurs in a timely manner.
- Require HOAs in new developments and work with neighborhoods to enforce existing HOA covenants.
- Encourage managed growth create conservation subdivision standards.

Based on your experience, what is working well regarding the City's zoning and subdivision regulations? What needs to change?

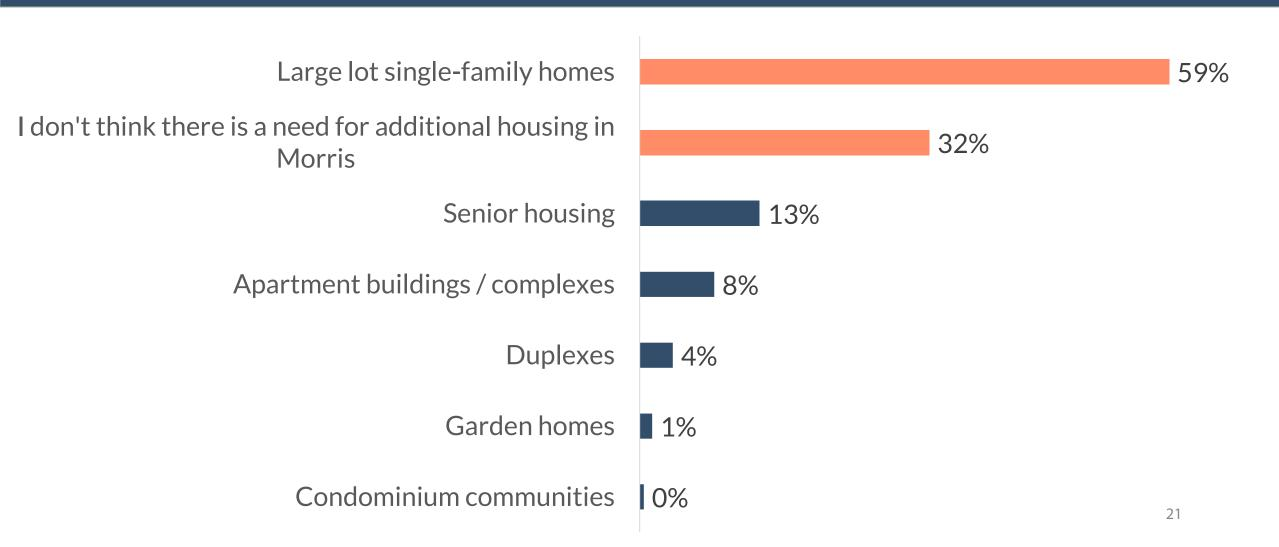
Question 5 (continued from previous slide)

- Require useable open space as a part of new residential developments.
- We need to enforce our existing rules and regulations.
- Ensure that the public is informed about zoning and development changes.
- Ensure the Planning and Zoning Commission gets the training that they need to make good decisions about the city's future.
- Adopt an annexation policy work with neighboring communities.
- Preserve large trees and scenic open space when new development occurs.
- Enforce the noise ordinance.

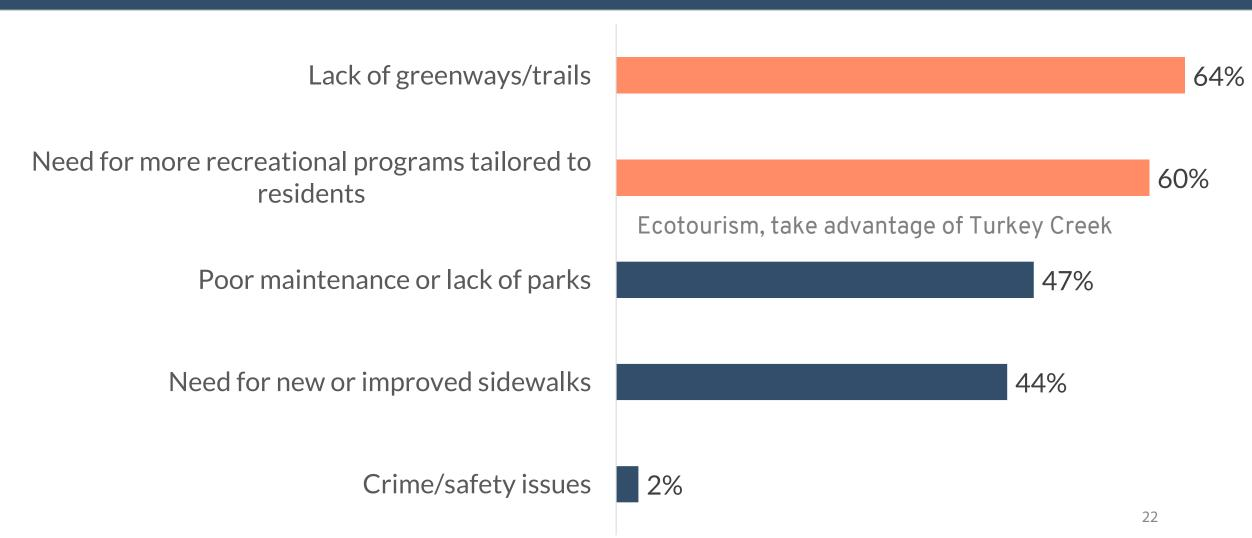
What types of business and/or additional services and amenities do you think are needed in Morris?



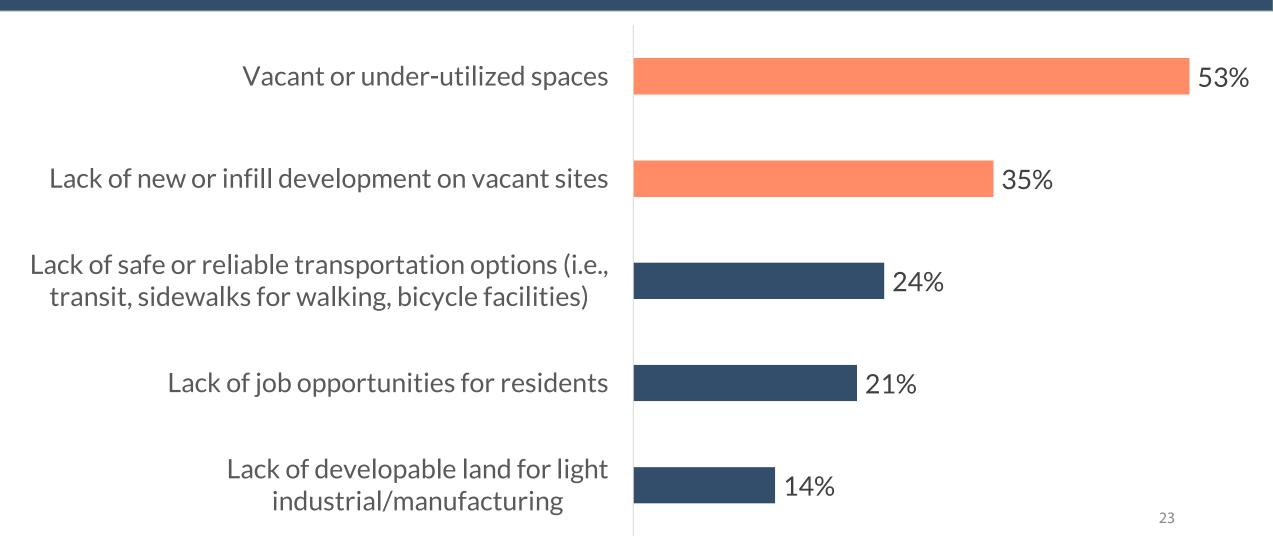
Which of the following housing types are most needed in Morris? (Choose all that apply)



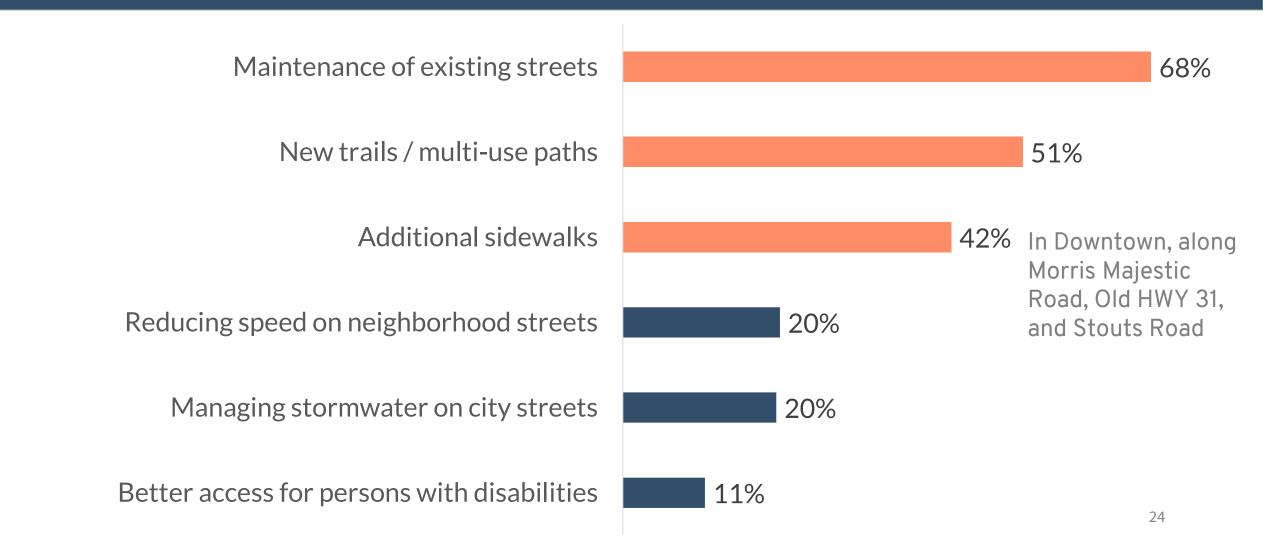
What do you feel are the biggest barriers to recreational opportunities in Morris? (Choose all that apply)

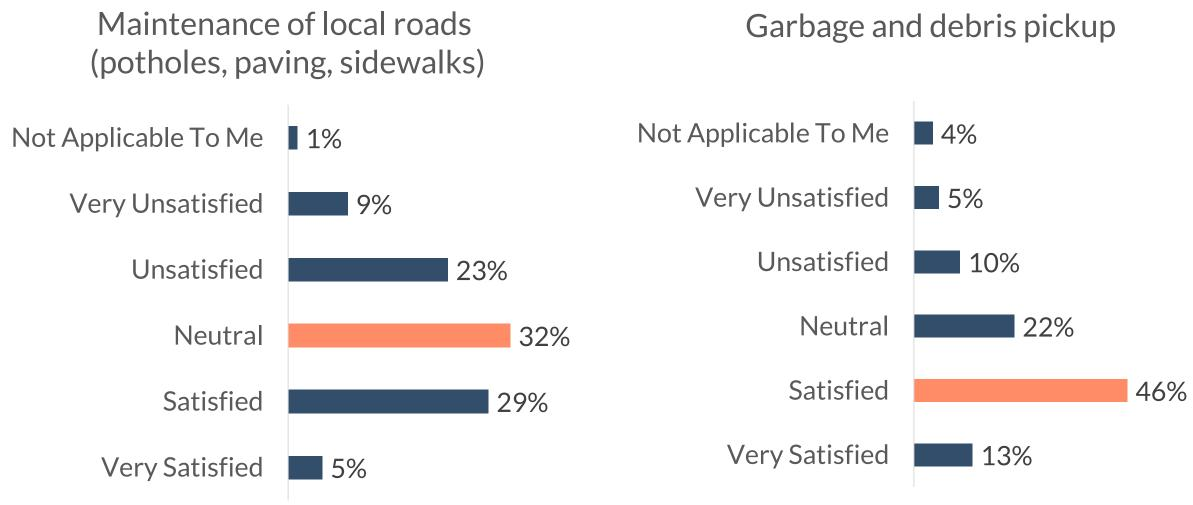


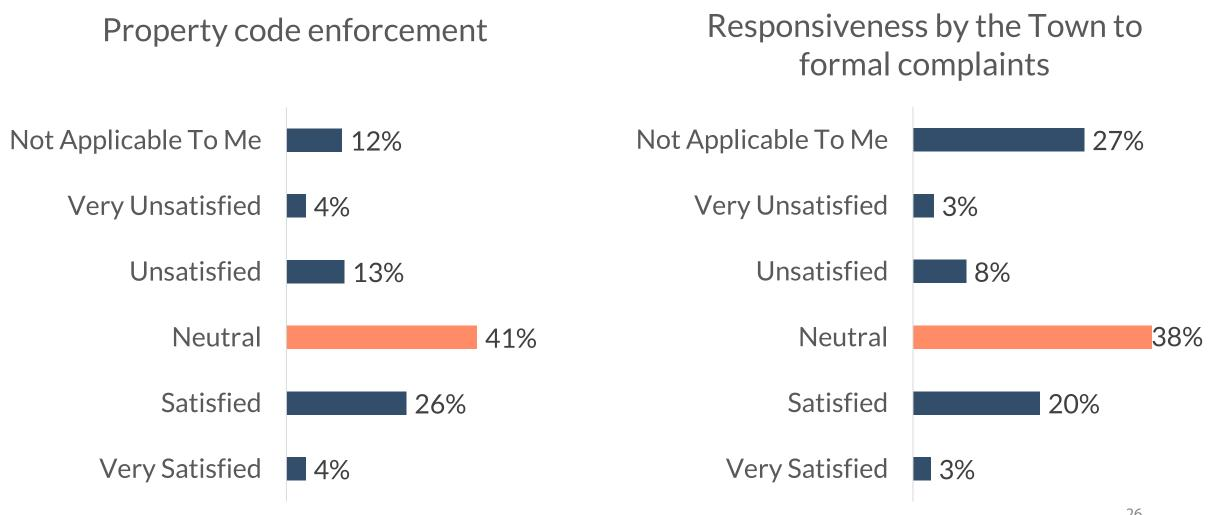
What do you feel are the biggest barriers to economic development in Morris? (Choose all that apply)

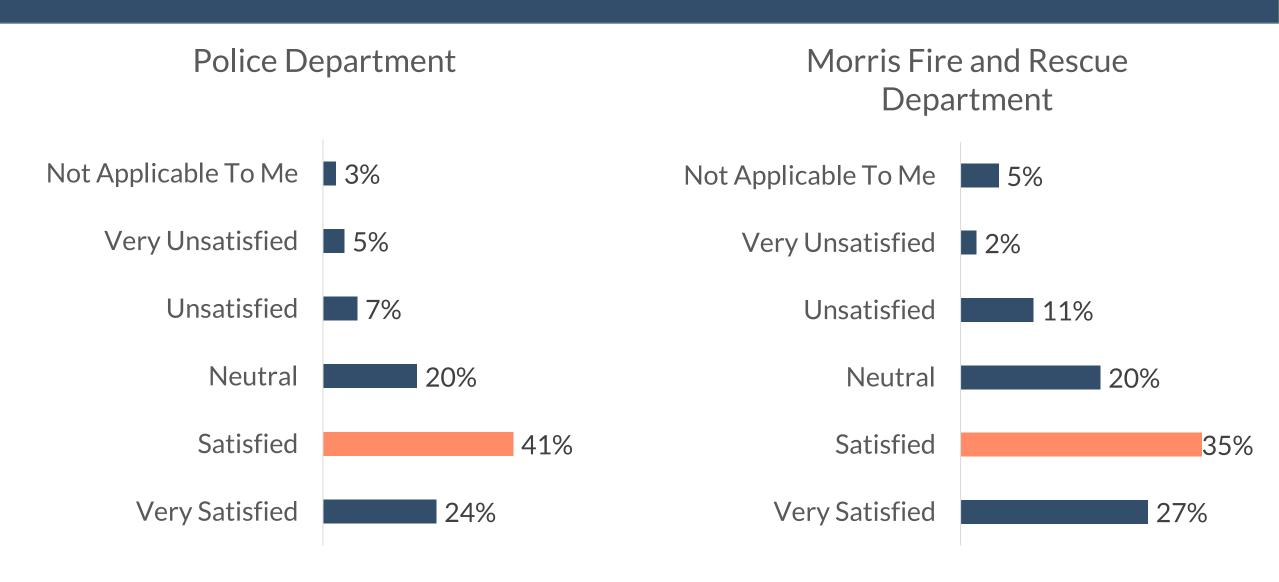


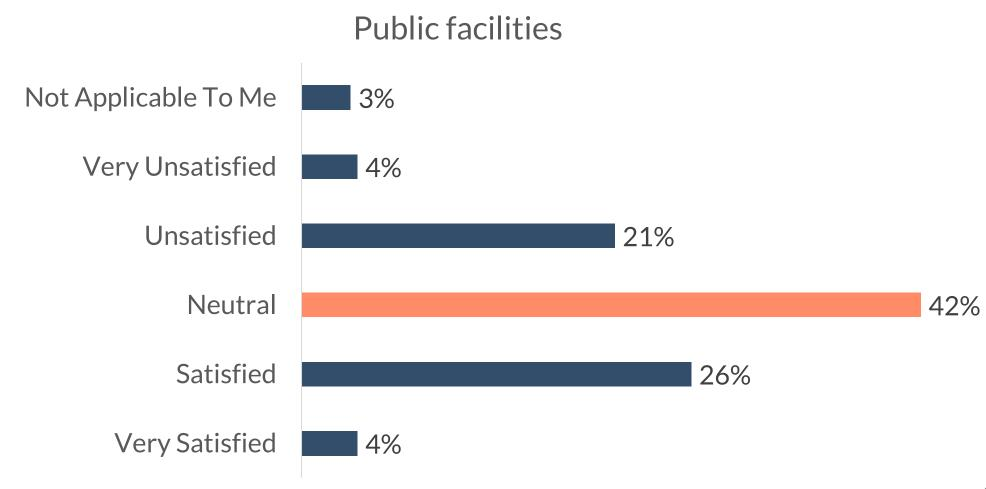
What should be the community's highest priority transportation investments? (Choose all that apply)

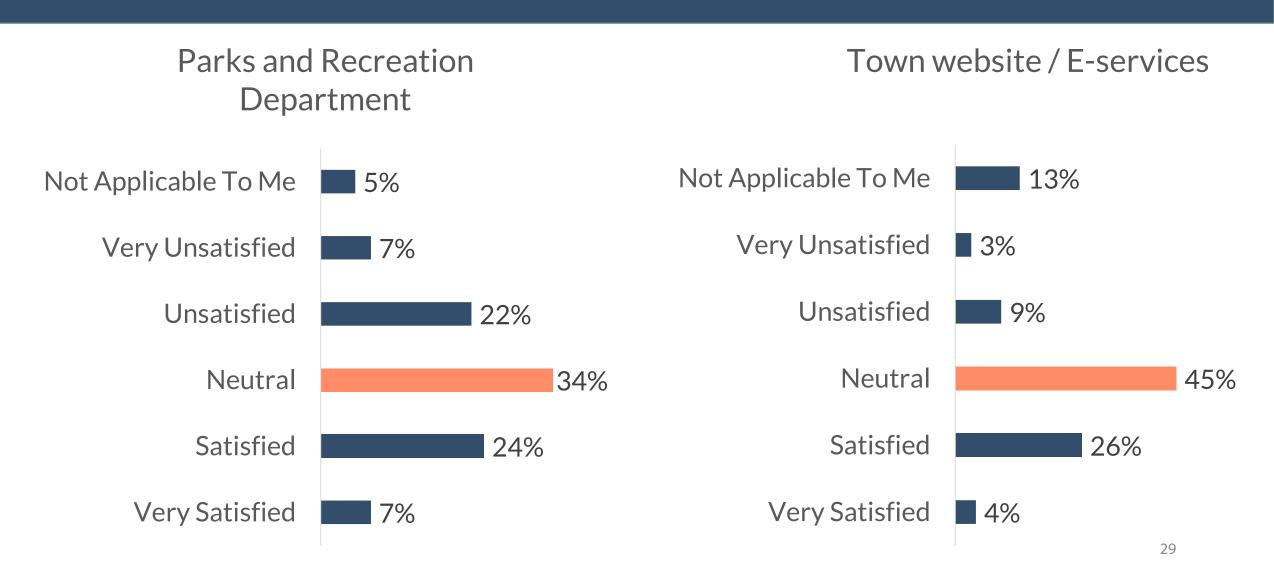




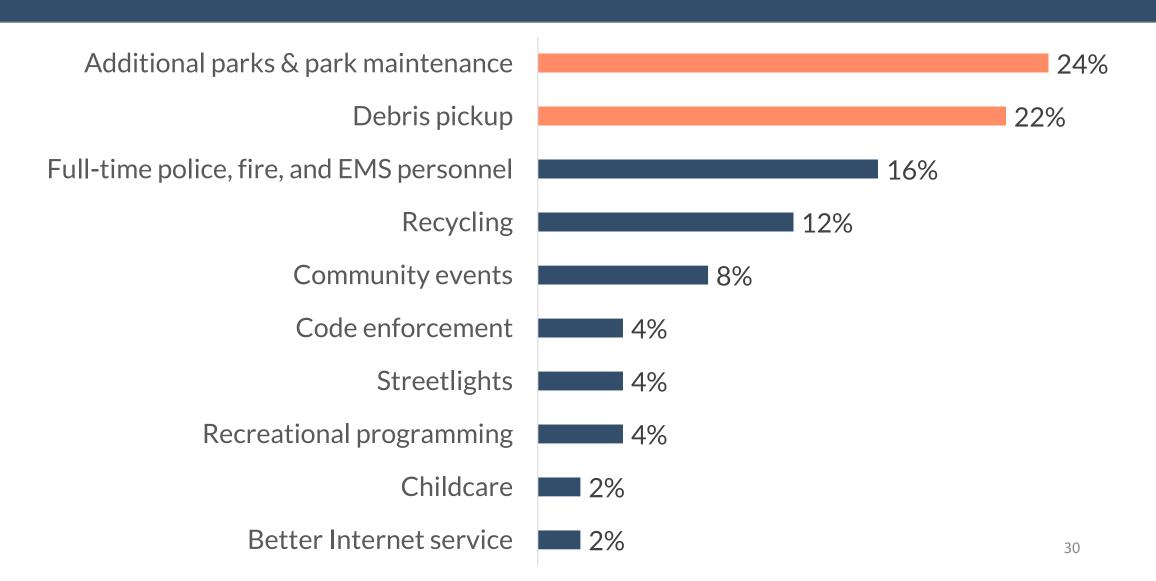




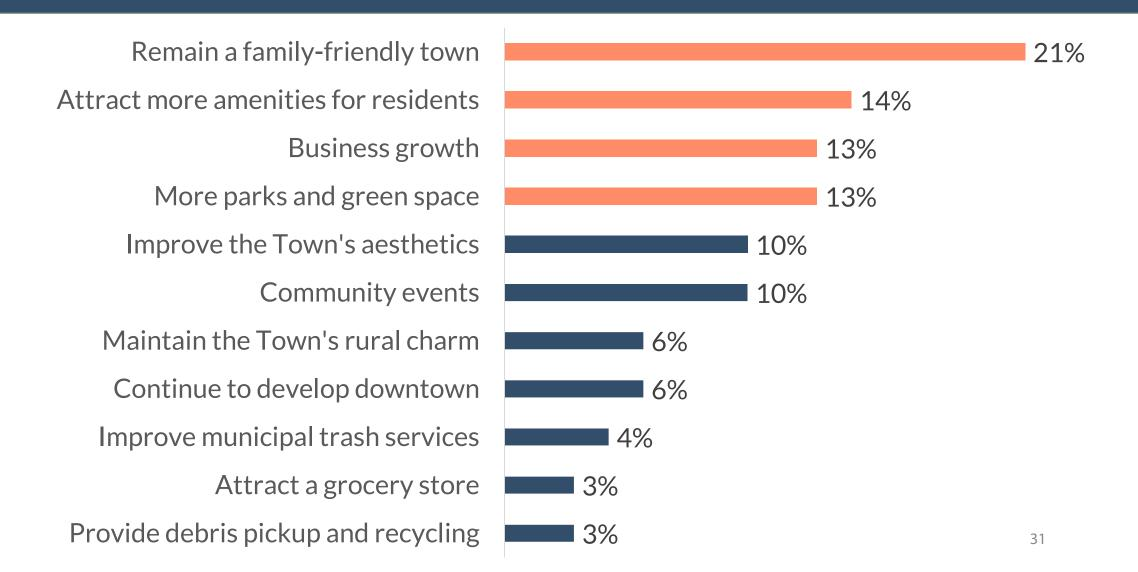




Are there any additional public services you would like to see in Morris?



My BIG idea for the future of my community is...



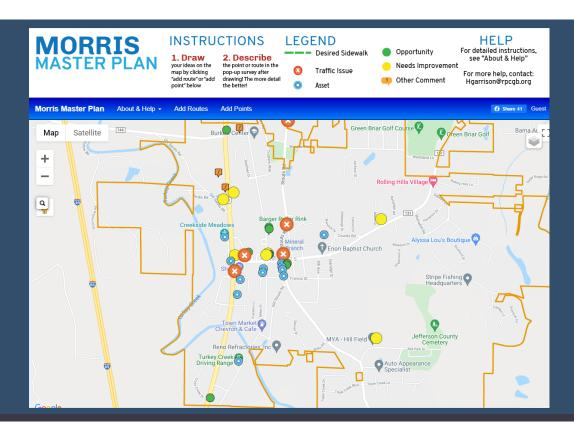
My BIG idea for the future of my community is...

- Growth while maintaining a small-town feel.
- Acquire land along Turkey Creek to build a greenway.
- Provide additional recreational programs and organized sports.
- Consider constructing a community center for events.
- Build on Food Truck Fridays by planning more community events.
- Attract additional amenities and businesses to make Morris self-sufficient.

- Enforce speeding on residential streets.
- Ensure that storm drains are in a state of good repair and explore expanding them to needed areas.
- More sidewalks so residents can walk to and around the central town area.
- Improve internet availability and reliability.
- Explore debris pickup and recycling pickup or drop-off.

Results from the "Map Your Ideas" Activity

37 comments

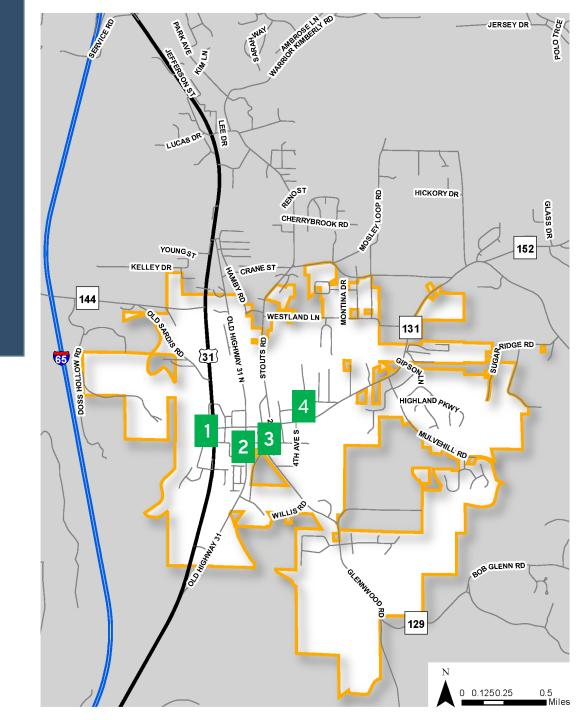


Assets

What assets should be preserved?

Comments:

- 1 This entrance is a beautiful gateway
- This boutique shop attracts visitors (2 mentions)
- Morris Town Park is a great venue for events such as Food Truck Fridays (4 mentions)
- The Snow Rogers House should be preserved

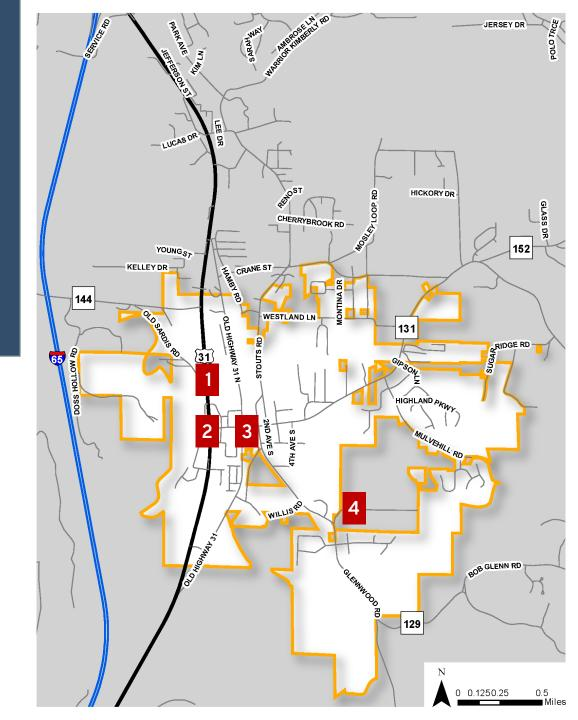


Needs Improvement

What locations in Morris need improvement?

Comments:

- 1 Blighted structure (2 mentions)
- Intersection of US 31 and Morris Majestic Road needs resurfacing
- Flooding along Morris Majestic Road, especially near Banks
 Street
- 4 Ballpark maintenance needed

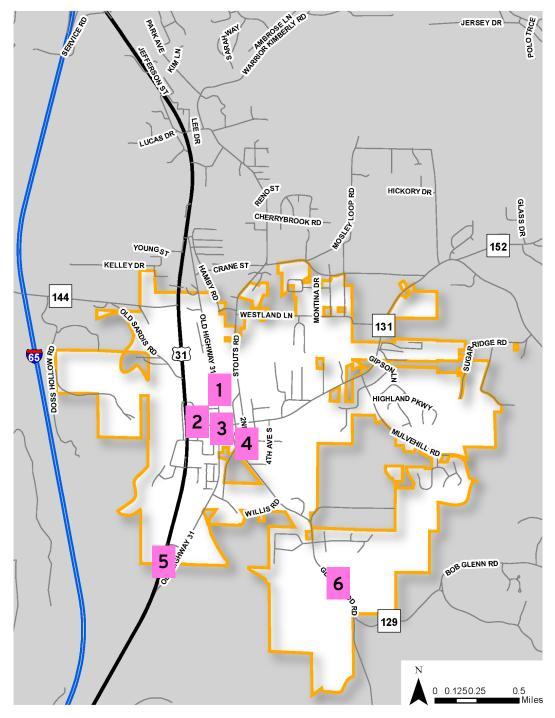


Opportunity

Where do opportunities exist in Morris?

Comments:

- Vacant building on Old Highway 31—potential for community event space
- Potential for gateway on Morris Majestic Road
- **3** Vacant Payless Drugs: prime location for another business (x3)
- Potential to expand Morris Town Park across Glennwood Road or construct a library here
- 5 Potential for gateway along US 31
- 6 Potential to enhance access to Turkey Creek above or below dam

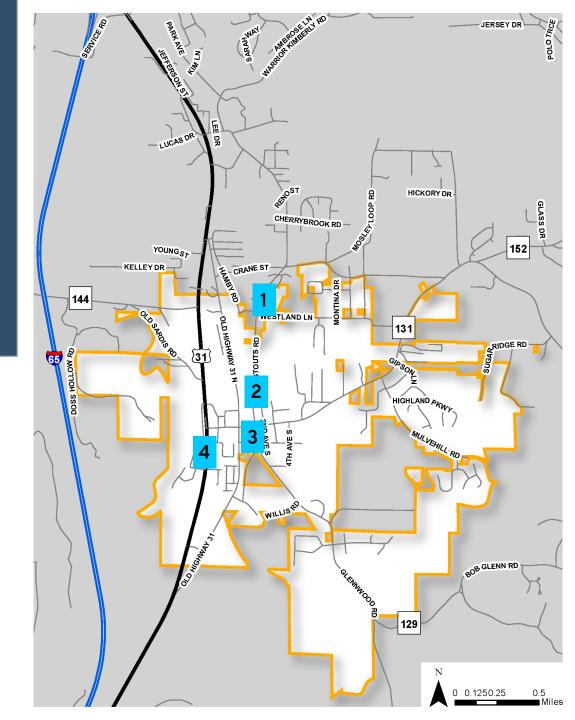


Traffic Issues

Where do significant traffic issues occur?

Comments:

- Speeding at curve on Stouts Road on the way to/from Kimberly
- Lack of stop sign at Stouts Road/ 2nd Ave intersection
- Difficult too cross Morris Majestic Rd to/from Stouts Road and Glennwood Road, especially in the morning
- 4 No left turn onto US 31 South from Charleston Place

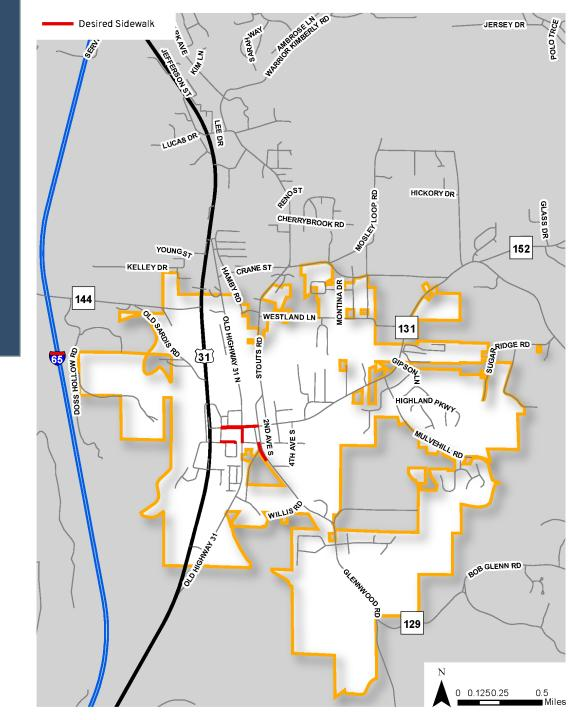


Desired Trails / Sidewalks

Where should Morris invest in new walking and bicycling connections?

Comment:

- Desire for sidewalks:
 - Along Morris Majestic Road
 - Between Jenkins Road and Banks Street (behind Charleston Place cul-de-sac)
 - Along Old Highway 31 in central town area
 - Along Glennwood Road south of Morris Town Park

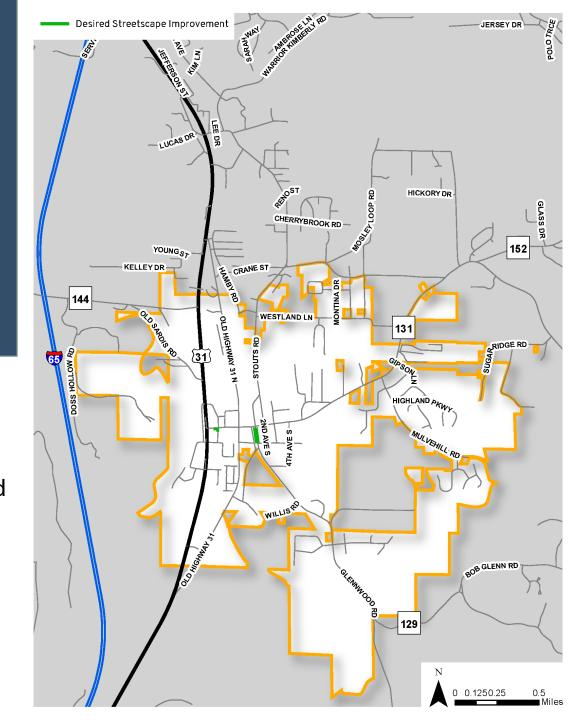


Desired Streetscape Improvement

Where should Morris invest in streetscape improvements?

Comment:

- Desire for streetscape improvements:
 - Corner of Morris Majestic Road and Morris Sardis Road
 - Glennwood Road near Morris Town Park



Results from the "Issues and Opportunities" Matrix Activity

12 comments



Economic Development

Business opportunities, partnerships, recruitment & retention, local government support, workforce development



What's Working

No responses



What's Not Working

No responses



What's Needed

- Restaurants
- Shops

Quality of Life

Central City Area of Morris, community facilities, parks and recreation, entertainment, shopping, and dining options, access to childcare and healthcare services, other



What's Working



What's Not Working



What's Needed

No responses

No responses

- Restaurants (2 mentions)
- Shopping

Community Development

Housing, senior housing, concentrations of distressed housing and problem areas, code enforcement, wayfinding, city gateways and signage, public safety; fire and EMS



What's Working



What's Not Working



What's Needed

No responses

No responses

Assisted living facility

Transportation and Infrastructure

Mobility choices, street maintenance, traffic issues and speeding areas, utilities and internet access



What's Working

No responses



What's Not Working

- Speeding on Glennwood Road from Ball Park Drive to Turkey Creek
- Speeding on Morris Sardis Road
- Drivers use Morris Sardis Road to bypass the signal at Morris Majestic Road and Highway 31, causing additional congestion



What's Needed

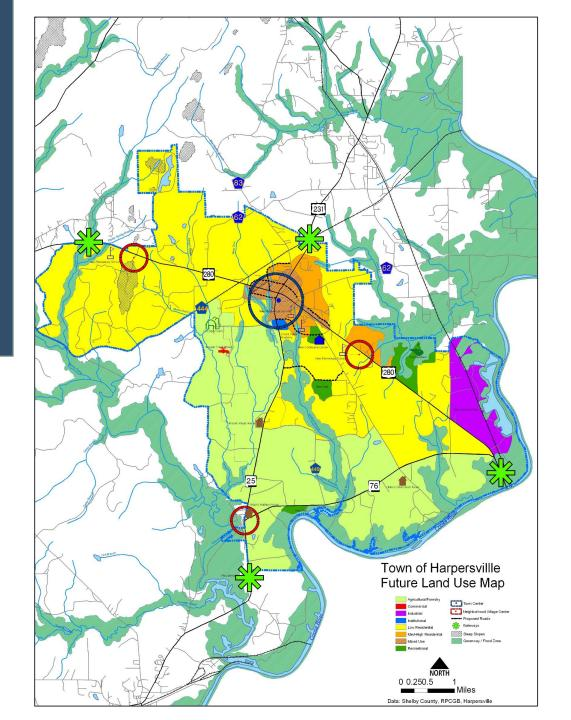
- Pothole repair on Old Highway 31
- Traffic control throughout the City, including during commute hours and when schools begin and end
- Desire for traffic lights at 4-way stop on Morris Majestic Road
- Desire for right turn lane from Morris Majestic Road to Highway
 31 North
- Improved internet service down Glennwood Road to City limits

Morris Master Plan

Next Steps

Draft a new Future Land Use Map

- The purpose of the Future Land Use Map is used to guide zoning decisions.
- Update the 2002 Comprehensive Plan map based on public input, Planning and Zoning Commission insight, etc.
- It needs to better align with your zoning map.
- Might require a separate work session within the near future.



MULGA TOWN MASTER PLAN

PLAN TOWN MASTER PLAN

LIVABILITY & PUBLIC SERVICES | 63



Action 4

Develop initiatives to minimize illegal dumping.

To combat and minimize illegal dumping, the Town should consider the following initiatives and programs:

- Post signs that educate citizens on illegal dumping fines and protected areas
- Install lighting in areas where illegal dumping occurs to deter violators.
- Install monitoring devices, motion sensing beepers, surveillance cameras, and provide additional police to patrol known

GOAL#3

ENHANCE AND EXPAND PUBLIC INFRASTRUCTURE.



Action 1

Conduct a sidewalk and street needs assessment to create a prioritized list of improvements.

According to 81% of the people who took

expected to increase to \$19,484.87 in Fiscal Year 2022.

To receive the funds, each municipality must provide a "local transportation plan" that identifies the projects for which the municipality will spend its allocated funding. In 2019, the Town adopted Resolution No. 2019-04 that stated that the Town would use the funds received by the Rebuild Alabama Act to fund any of the following listed projects:

- The maintenance, improvement, replacement, and construction of roads and bridges;
- Matching funds for federal road or bridge

the maintenance of existing internet infrastructure and plan for infrastructure upgrades. A partnership could include an application for funding through the Alabama Broadband Accessibility Fund.

GOAL#4

ATTRACT NEW BUSINESSES
THAT WILL DIVERSIFY AND
COMPLEMENT EXISTING
BUSINESSES.

Start drafting the Master Plan with topical goals and recommend actions for implementation







Action 2

Annually adopt a resolution for a Town Transportation Plan to receive Rebuild Alabama Act funds.

In 2019 the State Legislature approved the Rebuild Alabama Act that increased fuel taxes by 6 cents per gallon in 2019, 8 cents in 2020 and 10 cents in 2022. After 2023, increases will be determined every other year based on how much the cost of construction changes. Every municipality in Alabama receives a portion of the proceeds of the new state gas tax, and the portion varies according to the population and the mileage of roads within the municipality. Mulga's share was approximately \$11,690 in Fiscal Year 2020 and \$15,587 in Fiscal Year 2021 and is

that high-speed internet is accessible throughout the city.

Mulga citizens, like others that live in rural communities, want faster, cheaper internet just like their suburban and metrodwelling neighbors so that they can better work remotely, use online services, access shopping, news information, and government data. Primarily, the citizens of Mulga receive internet service through their cable company (AT&T or Charter), or through their land lines via a Digital Subscriber Line (DSL) connection. Although functional, these older internet systems are not upgraded that often, making them slower than those in the metro Birmingham area.

The Town should be pro-active about meeting with local service providers to encourage





Morris Master Plan

Maria Hines
Project Manager and Senior Planner
(205) 264-8445
mhines@rpcgb.org